DEPARTMENT OF THE AIR FORCE HEADQUARTERS UNITED STATES AIR FORCE WASHINGTON, D.C.

Approved for Release: 2020/02/07 C05114971

ATTN OF: AFRDS

will Access Regulated

Lassified Space Projects

Vumber

SUBJECT. System Comparison (U)

2 8 FEB 1969

TO: SAFRD (Dr. Flax)

1. (O/SAR) We have compared the costs, performance and schedules for Air Force Program 41? and the NASA/ESSA TIROS Operational Satellite (TOS) program. The information on which the review is based has been assembled from available NASA/ESSA program documents. We have not coordinated this letter with NASA or ESSA.

2. (S/NOFERN) The following assumptions are made:

a. Development, maintenance and operation costs of similar systems are assumed comparable.

b. Data quality is a function not only of the sensor, but the entire system including ground readout terminals and data processing subsystems.

c. Impact of encryption is equally severe for all systems. The current NASA position is that all R&D satellites will be shut off on direction rather than carry encryption devices. ESSA is not planning use of any encryption devices through 1973.

d. Civilian and military needs for broad scale global weather data, analysis and prognosis are common. NOMSS will meet military needs for this type of data except for frequency of observation.

e. The TIROS-M and Improved TOS (ITOS) satellites through 1973 are designed for operation only at ascending node times of 0900 or 1500 hours. Any other operation time will require development of a new spacecraft at a cost of at least \$18 million'(TIROS-M spacecraft development cost) and about two years time.

3. (S/SAR) Attachment 1 is the latest available summary of the NASA/ESSA programs. Attachment 2 shows the latest launch schedule. Attachment 3 is a draft of the recent DOD/NASA cost analysis in the meteorological satellite program area. Attachment 4 summarizes recurring costs for the two programs and their performance is compared in Attachment 5. Paragraph 12.1 of Section 12 in the Program 417 joint service plan summarizes the philosophy of a military meteorological satellite system.

SPECIAL HANDLING REQUIRED MOT RELEASABLE TO FOREIGN NATIONALS The information contained in this document will not be disclosed to foreign nations or their regresentatives.

GAOCT-3 Downgraded, et 12 year intervals; Not automatically declarified.

Underwrite Thur Cruntry's Might - Buy U.S. Saring's Bruds

Malin Staller

a. At present, ESSA plans only one TIROS-M/ITOS spacecraft on-orbit through 1974 at a 1500 ascending node time.

b. The 800 NM altitude of the ITOS satellites generates a problem in transmitting tactical quality data (.5 NM resolution) from the satellites to ground terminals. At present, it appears that the space-ground communications bandwidth required to handle the proposed ITOS-D 1/2 NM resolution data will exceed the state-of-the-art in the 1973 time period.

c. Based on the recent DOD/NASA cost savings analysis of the meteorological satellite area it was recommended that the planned system of one civilian satellite (TIROS/ITOS) and three Program 417 (Block V) satellites be continued for the near term.

d. A conflict in priorities results if the ITOS satellite coverage capability is limited because of partial subsystem failures. The primary ITOS coverage priority is the Continental U.S. The tactical military area of interest is overseas. Thus, an additional satellite would have to be launched for military coverage during crisis periods in the event of partial ITOS satellite failures. ESSA is presently not planning this kind of backup.

e. NASA/ESSA plans for spacecraft power necessary for accommodation of military needs are vague at present.

4. (S/DAR) Our conclusion is that Program 417 can satisfy military meteorological satellite requirements at about 1/3 to 1/2 the on-orbit costs of the ITOS system which is dedicated to national/international users.

WALTER R. HEDRICK, JR. Brigadiar General, USAF Director of Space DCS/Research and Development.

中心 建晶体的 法公司

2

5 Atch 1. Summary (U).

- 2. Launch Schedule (U).
- 3. Cost Analysis (S/SAR)
- 4. Summary of Recurring Costs (S/SAR).
- 5. Summary of Performance (S/SAR).

Approved for Release: 2020/02/07 C05114971 A...OSPHERIC MEASUREMENTS FROM SATE. FES

Robert M. Shios

"When you can measure what you are speaking about and express it in numbers, you know something about it; but when you cannot measure it, when you cannot express it in numbers, your knowledge is of a meager unsatisfactory kind." Lord Kelvin

Man's quest to understand, predict, and cope with his environment depends on his ability to measure it and to apply these measurements to models or hypotheses. Since man's environment is global and its changes are effected by a global distribution of the individual parameters, to understand and predict depends on a global observation.

Man's ability to measure his environment has steadily increased in the past two centuries with the use of barometers and anemometers. It has advanced not only in quantity but also in type with ability to calculate atmospheric constituents and temperature profiles. It has advanced by means of various tools or platforms such as balloons, buoys, and aircraft. The advent of the space age has enhanced man's ability to obtain the needed type and quantity of atmospheric measurements. Data obtained by satellites complement measurements from other platforms as a source of information to enable complete global observation and to help understand and predict atmospheric phenomena.

Atmospheric measurements made by using satellites as a platform have been those of cloud imaging and radiation and the measurements which can be inferred or deduced from these. Satellites used so far are the TIROS. Nimbus, and ATS (Figure 1). The current operational meteorological satellites (ESSA's), based on TIROS-type spacecraft, are spin-stabilized platforms placed in a sunsynchronous near-polar orbit to provide complete global coverage of the earth and its atmosphere once each day. These satellites provide both global and local readout of the cloudcover and some measure of reflected and emitted solar radiation. An improved operational system now under development will provide, in addition to global and local readout of daytime earth's cloudcover by TV cameras, observations of day and nighttime cloudcover through the use of an infrared radiometer. This will provide two observations in the day and one at night over the complete earth.

15 11.5 1

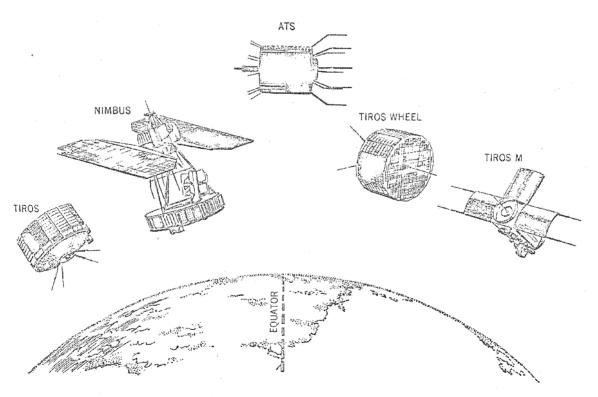


FIGURE 1. NASA METEOROLOGICAL SATELLITES

The Nimbus is an earth-oriented three-axis Approved for Release: 2020/02/07 C0511497 location of the spiral bands, spacecraft that serves as a platform to deve nevanced mensionment prohimanes. Like the TIROS and ESSA series, storm (Figure 2). Jet streams wan be detected by their of us a dedice-profession musing personal depositioned as complifie

complete earth coverage once per day for the visual observation and twice per day for radiation type measurements. The ATS satellites are designed to test and develop atmospheric measurement systems (and communications systems) from geosynchronous altitudes, thus providing continuous observations of specific areas of the earth. Although the ATS spacecraft are both spinand gravity-gradient stabilized, those which provided the atmospheric measurements were spin-stabilized. Projected for the future is an operational geosynchronous satellite system for continuous measurement of atmospheric parameters and for collecting and relaying of measurements from other platforms such as remote stations and buoys.

The accompanying table is a chronology of satellites which have provided atmospheric measurements and the specific sensors which were flown, a listing of planned satellites with their atmospheric sensors, and some vital statistics on the sensors which have been flown or which ars under development.

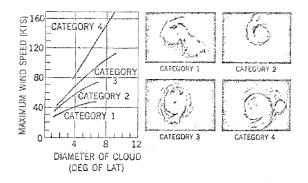
Sensors on the satellites flown to date were designed to map cloudcover by using visual and radiometric sensors and to map telluric and reflected solar radiation in the various spectral bands. Most sensors being developed for future use represent improvements of present sensors to provide better spatial and spectral resolution. Some will observe in several spectral bands to allow the inference or deduction of several atmospheric parameters for instance, temperature distribution. More importantly, they will provide a source of input to the numerical weather-prediction program which has been hampered until now by the lack of global observations.

Excellent descriptions and applications of these measurements appear in papers by W. Bandsen, "Experimental Approaches to Remote Atmospheric Probing in the Infrared from Satellites," GSFC X622-68-146 (May 1960), and W. Nordberg, "Development of Meteorological Satellites in the U. S.," GSFC X626-68-311 (Aug. 1968).

TIROS 1 was intended to demonstrate that satellites could be used to make atmospheric observations and that these observations could be used in weather analyses and forecasts. The first pictures received left little doubt that these two purposes were fulfilled. However, what was not obvious at the time was the extent to which instrumentation could be developed and the extent to which use could be made of these observations. The gradual evolution of technology, both engineering and scientific, has significantly advanced our ability both to measure and to apply these measurements.

First, the weather satellites have evolved into an operational system that can view the complete earth daily. From this capability comes a variety of assets: these include the ability to detect and map all cloud structures, and especially to detect and follow hurricanes, jet streams, and other mesoscale phenomena. For instance, we now have techniques which not only allow the location of the

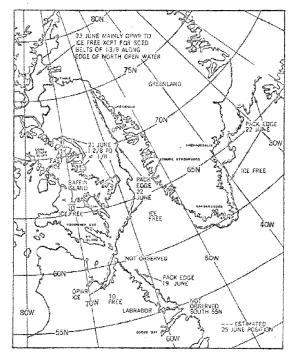
es of wind speeds in the but also permit reasonable est

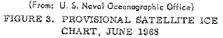


(From: A. Timchalk, L. F. Hubert, and S. Fritz. "Wind Speeds from TIROS Pictures of Storms in the Tropics." Meteorological Satellite Laboratory Report 33, U. S. Department of Commerce, Weather Bureau. February 1965)

FIGURE 2. CLASSIFICATION AND NOMOGRAM FOR ESTIMATION OF WIND SPEED

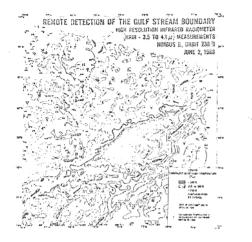
relation to cirrus clouds. A satellite system permits us to track and to observe the structure of macroscale phenomena





and to study the elimitology of clou stems and movements on a global basis. This leads to the development of reference atmospheres for use in many fields and to an understanding of the energy flux from low to high Intitudea.

Snow cover and sea ice can be readily identified in satellite photographs. Charts of ice boundaries (Figure 5) are propared and distributed regularly to shipping, subtary, resupply of arctic bases, and other interests. The continued performance of the satellite and the study of the visual images will provide the basis for a better understanding of the atmospheric processes on a global basis.



(From: G. Warnecke, L. M. McMillen, and L. J. Allison. "Ocean Currents and Sea Surface Temperatures Observations from Meteorological Satellites." NASA Technical Note (to be published, 1969).)

FIGURE 4.

From a corrective standpoint, satellite observations have shown that the average albedo of the earth and its atmosphere is some 5 percent below calculations based on extrapolations of land-based measurements. This difference may be explained by the over-estimate of total cloudcover from land-based observations as opposed to the observations made from satellites orbiting outside the atmosphere and viewing the total cloudcover.

Incorporation of the APT system into weather-satellite systems has provided the local user with a wealth of information in real time. Forecasting is less accurate, the longer the time from the observations and analyses used as its basis. A real-time picture of a cloud structure decreases the time period and increases forecasting accuracy.

These are only a few applications of data from the current operational system. If we now look to the application of the systems flown on the research spacecraft, and the capabilities of those specifically planned, we need little imagination to recognize their potentials in an operational system. The high-resolution infrared radiometer flown on Nimbus and the radiometers planned for the improved operational systems make observation at night as feasible and as prained, as visual scanning during the day. In addition, these data can be interpreted to provide reflected-surface temperatures, either ground or cloudtop. Further inference or correlation with other measurements will permit determination of the cloud height and, to some extent, of the cloud type, a parameter that is vital in numerous applications of cloud measurements. The availability of surface temperature in cloud-free areas (Figure 4) allows the analyses of occan currents relative not only to a temperature field but also to the direction of movement.

Several of the sensors to be flown on Nimbus B2 and D. as well as the vertical temperature profile radiometer planned for a future improved operational spacecraft, will provide radiation measurements from which the vertical distribution of temperature can be inferred or computed on the basis of correlations with other measurements. Some will also furnish data for use in calculating the distribution of other atmospheric constituents such as water vapor and ozone. These measurements, important in the synoptic methods of atmospheric analysis, are vital to the dynamical or numerical weather-prediction program which promises to provide atmospheric circulation analyses and forecasts for periods much longer than currently possible. The mere number of variations of sensors that can obtain these measurements is evidence of their importance: The IRIS (infrared interferometer spectrometer) is a Michelson-type interferometer designed to measure the earth's spectral radiances in the 5- to 20-micron wavelength interval, with a spectral resolution equivalent to 5 reciprocal centimeters. These radiances will be used to determine the characteristics of ozone and water vapor and to infer the temperature structure of the atmosphere. The SIRS (satellite infrared spectrometer) is a Fastie-Ebert grating spectrometer designed to measure earth's spectral radiances in the carbon dioxide absorption band for inferring the temperature structure of the atmosphere (Figure 5). The VTPR (vertical temperature profile radiometer) contains 8 filters (6 in the carbon dioxide band, 1 in the water vapor band, and 1 in the window). It is intended solely to infer temperature profiles.

In addition to these sensors, there are the quasisatellite instruments like IRLS and OPLE which can collect and rapidly distribute in situ measurements from remote stations, buoys, balloons, etc. IRLS (the interrogation, recording and location system) is designed to obtain near-real-time data generated by unmanned instrumented platforms in the atmosphere (balloons) and on the earth's surface (buoys). Data from these platforms are automatically transmitted to orbiting spacecraft for subsequent readout at ground stations. The data can be used to locate the station; and, if the station (such as a balloon) is moving with the wind, the wind can be calculated. OPLE is a system similar to IRLS with the major exception that position is determined by the U.S. Navy's ground-based Omega navigational system. The OPLE (Omega position-location experiment) is compatible with geosynchronous satellites, whereas IRLS is compatible with polar-orbiting spacecraft.

Recent exploration of the ATS-1 images of cloudcover (Figure 6) on an hourly basis has demonstrated the potential of defining winds in the tropical areas and the

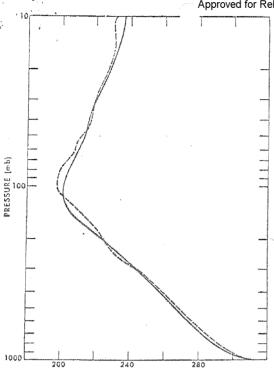


FIGURE 5. DEDUCED TEMPERATURE PROFILE IN CLEAR SKIES FROM DATA IN THE 15-MICRON CAR-BON DIOXIDE BAND ACQUIRED AT 7:57 A.M. CST BY A BALLOON-BORNE VERSION OF SIRS (SOLID LINE). THE BALLOON WAS LAUNCHED TO AN AL-TITUDE OF 100,000 FT. ON SEPTEMBER 11, 1964 FROM PALESTINE, TEXAS. THE DASHED LINE IS THE NOON CST PROFILE FROM THE FORT WORTH RADIOSONDE. (AFTER WARK ET AL., 1967).

movement of vorticity patterns from the southern to the northern hemisphere. Briefly, the estimation of cloud type and height and their dependence upon movement (as opposed to dynamical forces evidencing stationary cloud structure), together with the recognition of identical clouds from one image to another at hourly intervals, afford an opportunity to measure winds and vorticity. These measurements have pointed to the probability of air motion from the southern hemisphere with cyclonic motion to the northern hemisphere with anticvclonic motion. Initiation of a continuous-viewing capability by means of an operational synchronous-satellite system means that these observations can be applied to a verification of this hypothesis and can thus lead to a better understanding of the worldwide exchange of atmospheric energy.

The use of WEFAX through the ATS I and III satellites has demonstrated the practicality of transmitting data collected and analyzed at a central location to users in remote or distant locations which either cannot provide

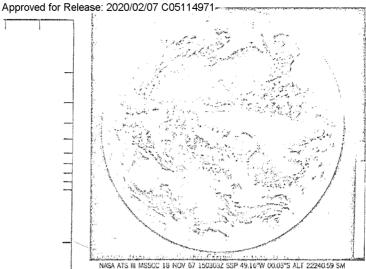


FIGURE 6. ATS-3 SPIN-SCAN COLOR CAMERA PHOTOGRAPH, NOV. 18, 1967, 1809Z

facilities of their own or cannot obtain these analyses more efficiently.

Current ideas for future satellites are primarily extensions of current capabilities, such as improved radiometric observations. We can also use satellites to measure sferics and sea state through the use of microwave radiometers, lasers, etc.

Just as the possible applications of current technology (use of multicolor imaging, for instance) elude us now, so did the applications of visual and radiometric measurements ten years ago. We are better able to visualize the possibility of using satellites to obtain regularly the measurements required, but not necessarily sufficient, to understand and predict our environment. These measurements include those made globally and on a quasi-continuous basis.

Our ability to apply these measurements will decide whether or not we can advance in our understanding. More specifically, we are faced with the problems of processing and applying the wealth of data available from all sources, but particularly from satellites. The "data explosion" is real. Space-age technology has exceeded our ability to assimilate and apply the measurements. Just as atmospheric scientists of the World War If era were educated and stimulated in the use of upperair data, we must educate and stimulate the scientists in the use of satellite data. The potential is great. We have the ability to measure on a global scale, to provide measurements from outside as well as inside our environment, and to make these measurements available in real time. Our knowledge of the atmosphere should not be of "a meager and unsatisfactory kind," but of an abundant and powerful kind which can help to solve some of the pressing problems of our civilization.

Designation		Launch	Orbit (N	(ominal)	Makagunlaulas Proven	
Prelaunch	In orbit	Date	Inclination (degrees)	Altitude (n.m.)	Meteorological Sensor Complement	Remarks
Nimbus F		_	-	-	-	
ATS F		-	-	-		
ATS G		-	-	-		
TOS - <u>TIRO</u> TOS - <u>Impre</u> ESSA - <u>Envir</u> ATS - <u>Applit</u> D/N - <u>Day</u> a SELR - <u>S</u> tored	utional TIROS S Operational j oved TIROS Op onmental Scie cation Technol nd night capab	- (ESSA-fund System (ESSA erational Sys nces <u>SA</u> tollite ogy <u>S</u> atellite ility	ed spacecraft ir -funded operati tem - (ESSA-fu e - (TIROS OT-2	ional program) nded operation:		
· · · · · · · · · · · · · · · · · · ·			ATMOSPHER	IC SENSORS		
(5-6) + (5-6	lium <u>R</u> esolutio legree field-of nannel scannin OS & Nimbus v bands (micros <u>TIRC</u> 6.0 8 0.2	 view, 30-nm g instrument with varying s ns), as follow OS IV - 6.5 - 12 - 6.0 	t resolution) flown on sensor spec- s: <u>TIROS VII</u> 14.8 - 15.5 8 - 12 0.2 - 6.0 8 - 30 0.55 - 0.75	white and wave rad TIROS II Applicati FPR (<u>F</u> lat <u>Pl</u> omnidire ESSA II, Applicati	nal - A pair of hemispheri I one black, to measure lo iation over the entire ear I, IV & VII on: Radiation balance (lou emission - albedo) ate <u>Radiometer</u>) - A varia ctional radiometer V, VII - TOS-G - TIROS-1 on: Same as omnidirectio Resolution Infrared Radior	ng- and short- h's disc ng-wave tion of the M - ITOS A,B,C nal
	6.7 10 - 11	6.7 10 - 11			ith spectral bands (micron	
	14 - 16 5-30 .2 - 4.0	14 - 16 20 - 23 0.2 - 4.0		3.5 - 4.1 (5-n		(D) (5-nm res) (N) (5-nm res)
S C R T S Wide-Angle Co chopped ra blackbody	torm tracking urface temp. floudtop height tadiation balan 'ropospheric w tratospheric te	s ce vater vapor emp. and circ 50 nm)-resolu neasure the e und albedo of	tion un- quivalent	Applicati	<u>TIROS M & ITOS</u> 0.52 - 0.73 (VIS) (2-nm r 10.5 - 12.5 (IR) (4-nm re on: Cloudcover mapping Storm tracking Surface temp. Cloudtop height (abso measurements, nigh ed <u>Interferometer Spectron</u>	s) lute emission ttime only)

• NASA-ESSA METEOROLOGICAL Approved for Release: 2020/02/07 C05114971 SUBSYSTESM (Continued Nimbus D 6.3 - 50 microw, spectral resolution 0.6 - 0.7 microns visual channel 3 em -1 10.5 - 12.5 microne IE channel Specific operational spacecraft not Application: Vertical profiles (Temp. H.O, Og. assigned ete.) Application: Cloudcover mapping SIRS - Satellite InfraRed Spectrometer Storm tracking Surface temp. Nimbus B-2 - 8 channels (7 in CO₂, 1 in 11-Cloudtop heights micron window - spectral resolution 5 cm⁻¹ Albedo Nimbus D 14 channels (7 in CO2, 6 in rota-VTPR - Vertical Temperature Profile Radiometer tional H2O, 1 in 11-micron win-- 8 channels in the CO_2 band, 1 in the dow, spectral resolution 5 $\rm cm^{-1}$ H₂O rotation band, 1 in the 11-micron window. Field-of-view is 2 degrees; Application: Vertical temp. profiles (Nimbus linear resolution is 25 miles B-2) Vertical profiles, temperature & Application: Vertical temperature profiles H₀ O (Nimbus D) Proposed - Very High-Resolution Radiometer THIR - Temperature Humidity Infrared for Synchronous Altitudes Radiometer A scanning radiometer operating in the 10.5 to Nimbus D - 10.5 - 12.5 micron, 4-nm resolution 12.5-micron spectral region containing an 8-inch-6.5 - 7.0 micron, 12-nm resolution aperture diameter cassegrain telescope and a cooled Application: Cloudcover mapping (80°K) detector to provide subsatellite ground resolu-Storm tracking tion of approximately 8 nm Surface temp. Cloudtop heights Application: Cloudcover mapping Air mass discrimination - vertical Storm development/tracking motion Surface temp. Jet stream location Cloudtop heights Upper level winds FWS - Filter Wedge Spectrometer • CAMERA SYSTEMS Nimbus D - 1.2 - 2.4 microns 3.2 - 6.4 microns 1/2" VID - Standard TIROS vidicon - 500-line Application: Determine liquid water or ice con-W - Wide-angle lens - 104° (74° side to tent of clouds (1.2 - 2.4)side) Vertical temp. profile (4.3 CO2 band) M - Medium-angle lens - 78° (56° side to Vertical H₂O profile (6.3 H₂O band). side) N - Narrow-angle lens - 12.7° (10° side MUSE - Monitor of Ultraviolet Solar Energy to side) Measures solar radiation on 5-100 A wide spectral intervals from 1200 A to TIROS and ESSA I 2600 A Nimbus B-2 & D AVCS - Advanced Vidicon Camera System - 1" vidicon - 800 line - .45 - .65 microns. Application: Energy input into the stratosphere Nimbus I, II - ATS II - ESSA III, V, VII -TOS-G - TIROS-M - ITOS A, B, & C. BUV - Backscatter UltraViolet - Spectrometer to measure intensity of solar radiation APT - Automatic Picture Transmission - 1" reflected by atmosphere in 14 intervals, vidicon - 800 line - 0.45 - 0.65 microns. each 10 A wide over spectrum from 2500 to side)0.45 - 0.65 microns - provide local to 3400 A readout only. TIROS VIII - Nimbus I, II - ESSA II, IV. Nimbus D VI, VIII - TOS-H - TIROS-M - ITOS A,B, Application: Vertical distribution of ozone с. · PLANNED FOR ITOS IDCS - Image Dissector Camera System - 0.45 -VHRR - Very High Resolution Radiometer -0.65 microns. - 760 line 0.5 nm resolution ATS III - Nimbus B-2, D

Maren"

CHRC

LOGY OF METEOROLOGICAL SATELLITL

Designation		Launch	Orbit (Nominal)		Meteorological Sensor		
Prelaunch	In orbit	Date	Inclination (degrees)	Altitude (n.m.)	Complement	Remarks	
TIROS A-1	TIROS I	Apr. 1, 1960	48	400	2-1/2" vid (1W+1N lens)	First met. sat.	
TIROS A-2	TIROS II	Nov. 23, 1960	48	400	2-1/2" vid (1W+1N lens) 1 MRIR 1 wide-angle conrad.	First IR	
TIROS A-3	TIROS III	July 12, 1961	48	400	2-1/2" vid (2W lens) 1 MRIR 1 wide-angle cone rad. 1 omnidir. rad.		
TIROS D	TIROS IV	Feb. 8, 1962	48	400	2-1/2" vid (1W+1M lens) 1 MRIR 1 wide-angle cone rad. 1 omnidir. rad.		
TIROS E	TIROS V	June 19, 1962	58	400	2-1/2" vid (1W+1M Iens)		
TIROS F 🛸 —	TIROS VI	Sept. 18, 1962	58	400	2-1/2" vid (1W+1M lens)		
TIROS G	TIROS VII	June 19, 1963	58	400	2-1/2" vid (2W lens) 1 MRIR 1 Omnidir. rad.		
TIROS H	TIROS VIII	Dec. 21, 1963	58	400	1 APT 1-1/2" vid (W lens)	First APT	
Nimbus A	Nímbus I	Aug. 28, 1964	Sun-sync	600	1-trimetrogon AVCS 1 HRIR (S&LR) 1 APT	First HRIR	
TIROS I	TIROS IX	Jan. 22, 1965	Sun-sync	400/1600	2-1/2" vid (2W lens)	First worldwide cov first cart- wheel mode	
TIROS (OT-1)	TIROS X	July 2, 1965	Sun-sync	400	2-1/2" vid (2W lens)	Axial mode	
TIROS (OT-3)	ESSA-I	Feb. 3, 1966	Sun-sync	400	2-1/2" vid (W lens)	First opnl. sys.	
TIROS (OT-2)	ESSA-II	Feb. 28, 1966	Sun-sync	750	2 APT	First opnl. sys.	
Nimbus C	Nimbus II	May 15, 1966	Sun-sync	600	1-trimetrogon AVCS 1 HRIR (S&LR) 1 MRIR		
TOS A	ESSA III	Oct. 2, 1966	Sun-sync	750	2 AVCS 1 FPR		
ATS B	ATS I	Dec. 7, 1966	Geosync		1 SSCCE (B&W) WEFAX	First meteor. geosyn sat first WEFAX	
tos b	ESSA IV	Jan. 26, 1967	Sun-sync	750	2 APT		
ATS A	ATS II	Apr. 6, 1967			1 AVCS	· · · · ·	
TOS C	ESSA V	Apr. 20, 1967	Sun-sync	750	2 AVCS 1 FPR		
ATS C	ATS III	Nov. 5, 1967	Geosync		1 SSCCE-color 1 IDCS WEFAX OPLE	First color- First data col- lection	
tos d	ESSA VI	Nov. 10, 1967	Sun-sync	750	2 APT		
Nimbus B		May 18, 1968	Launch vehio failure	cle	See Nimbus B-2		

"White"

Cest,p	umuni	- Aj	proved for Relea	se: 2020/02	2/07 C05114971	
Prelaunch	In orbit	Läun. Date	Inclination (degrees)	Altitude (n.m.)	Meteorole, cal Sensor Complement	Remarks
ATS D	ATS IV	Aug. 10, 1968	Launch vehicle failure	. entered	1 IOC	
TOS E	ESSA VII	Aug. 16, 1968	Sun-sync	750	2 AVCS 1 FPR	
TOS F	ESSA VIII	Dec. 15, 1968	Sun-sync	750	2 APT	
		PI	ANNED AS OF	JANUARY	1969	
Nimbus B-2		May 1969	Sun-sync	600	1 IRIS 1 SIRS 1 HRIR (D/N) (S&LR) 1 MRIR 1 MUSE 1 IDCS 1 IRLS	
TOS-G	ESSA 9	Feb. 1969	Sun-sync	750	2 AVCS 1 FPR	
TOS-H		On call	Sun-sync	750	2 APT	
ATS E		Aug. 1969	Geosync	-		
TTROS M		May 1969	Sun-sync	775	2 AVCS 2 APT 2 HRIR (S&LR) 1 SPM 1 FPR	
Nimbus D		Mar. 1970	Sun-sync	600	1 IRIS 1 SIRS 1 FWS 1 BUV 1 THIR 1 SCR 1 MUSE 1 IDCS 1 IRLS	
ITOS A		Nov, 1969	Sun-sync	775	2 AVCS 2 APT 2 HRIR (S&LR) 1 FPR 1 SPM	
ITOS B		On call .	Sun-sync	775	2 AVCS 2 APT 2 HRIR (S&LR) 1 FPR 1 SPM	
ITOS C		On call	Sun-sync	775	2 AVCS 2 APT 2 HRIR (S&LR) 1 FPR 1 SPM	
ITOS D		On call	Sun-sync	775		
itos e		On call	Sun-sync	775		
Nimbus E		-	-	-]	, Balan V	

- SSCCE Spin Scan Cloud Cover Experiment ATS-B - Black & White - ATS I ATS-C - Three Color - ATS III
- IOC Image Orthicon Camera (Day/Night) also contains movable mirrors to select specific areas. 800-TV-line horizontal resolution and 620-TV-line vertical resolution.
 - ATS IV

Y, MASA-ISSA METIÒROLOG

· PROPOSED

High-Resolution Color Camera Experiment (for Synchronous Orbit)

A two-camera system (5000 line each), one to image the entire earth with ground resolution of 1.8 miles/TV line and one covering 2° with stepping capability and approximate resolution of 0.2 mile/TV line.

High-Resolution Multi-Spectral Camera

A 2-inch return-beam vidicon with resolution in excess of 4000 TV lines or 200-ft, ground resolution while viewing a 100×100 -statute-mile area.

- OTHER
 - WEFAX <u>WEather FACsimile</u> Transmission of weather data by satellite facsimile

ats I, III

- OPLE Omega position location equipment -Data collection from remote sensors ATS III
- IRLS Interrogation, recording and location system

Nimbus B-2 - Data collection and ranging

Nimbus D - Data collection, ranging, and wind tracing

SPM - Solar proton monitor - Measure flux of protons in the 10, 30 and 60-Mev range and electrons in the 100 and 750kev range

TIROS-M, ITOS A, B, C

SCADS - <u>Scanning Celestial Attitude Determina-</u> tion <u>System</u> - Attitude determination to better than 0.1 deg. accuracy in three axes

Not scheduled

(See Force word Ser Schedule Limitations Imposed by Technology, Funding and Requirements) N \mathbf{x}_{i} 18 FY-1969 FY-1970 TY-1971 FY-1972 FY-1973 89 H (Reserve). TOS APT ESCA 9 TOSG ϵ_{ij} AVCS Y TIROS M AVOS, APT, SR n Sjore ITOS A, B Operational AVCS. APT. SR Satellite and approximate life \odot ITOS-C • . 41. AVCS, APT, SR Reserve Satellite $^{\circ}$ -L/LOS+D Mana and manage APT, SR. (VHRR []) Prototype \bigcirc Satellite GOES IA SSC WEFAX DCSR à _ C ITOS Z -35-APT, SR, VHRR ITOS--F SR, VHRR (VTPR (]) AVCS Period spanned by primary sensors APT . SR Jaco man And the Contraction of the Contr VERR 5 C GUTPR \mathcal{T} CY 1969 64 1970 CY 1971 CY/1972 CY 197

Figure \mathcal{S}_{\star} Projected Schedule for Operational Satellites and Primary Sensors

NOTE: How should ATS-1 be shown?

WGRAINS FAPER

A. Satellite System Combinations to Meet Requirements:

NOTE: One civilian satellite is imperative in view of international aspects. Costs shown are in millions and reflect total on-orbit costs including all launch services.

	Separate Civil-Military System All Civil	Planned Mixture
•	1 Civil Satellite \$9.6 4 Civil \$38.4 4 Mil Satellites 10.9 TOTAL \$20.5	l Civil \$9.6 3 Mil <u>8.2</u> \$17.8
в.	Development and Production Costs: (\$ in millions)	
	NASA (R&D) FY-69	Estimated FY-70
	Supporting Research & Technology4.8TIROS/TOS Improvements5.8NIMBUS31.9ATS Experiments1.3Launch Vehicle (NIMBUS Only*)7.6	4.9 5.2 29.2 .7 6.8
	R&D TOTAL \$51.4	\$46.8
	*ATS launch vehicle costs are charged to the ATS	5 program.
	ESSA (Production-Reimbursable) FY-69	FY-70
	ITOS 10.0 Launch Vehicle/Service 2.2	6.0 <u>4.2</u>
	Prod. TOTAL \$12.2	\$10.2
	NASA/ESSA TOTAL 63.6	57.0
×	DOD	
	Development (Block V) 10.6	9.5
	DEV. TOTAL 10.6	9.5
	Production - Spacecraft (Block V) 0 Launch Vehicles/Service 3.2 (1.7+1.5)	4.5 3.2
	PROD. TOTAL 3.2	7.7
	DOD TOTAL 13.8	17.2 Attch#2
		GROUP-3 lowngrader at 12 year intervals Not automatically perlassified.

SUBJECT: Analysis of Possible Near-Term Cost Savings in the NASA/DOD Meteorological Satellite Program Area (U)

Approved for Release: 2020/02/07 C05114971

Len Len I & Hand H

TO: Homer E. Nevall Associate Administrator National Aeronautics and Space Administration Dr. John S. Foster, Jr. Director of Defense Research and Engineering

NGINIG PAPER

Block

Introduction:

(U) Based on the Terms of Reference drafted 23 July 1968, a small group of NASA/DOD personnel met during the period of 25 July to 14 August 1968 to review program alternatives and determine any possible near-term cost savings. Mr. David Johnson of ESSA was invited to meet with the group on 25 July in the capacity of an expert technical advisor.

(U) Military operational requirements, including current and planned ways of meeting them, as well as R&D responsibilities and efforts were reviewed and discussed. The discussion which follows, is based on this review and on those inputs provided by Mr. Johnson on 25 July. Discussion:

(S/SAR) — In the discussion of the kinds of observations needed from the operational system, the military requirements considered were those contained in Attachment 1. Civilian requirements were stated by Mr. Johnson to be essentially the same as the military although no formalized parametric requrements listing was obtainable from ESSA. Civilian observation frequency requirements were not considered to be as stringent as those of the military. Further, the civilian need is for global stored data as well as global, realtime direct readout of APT (Automatic Picture Transmission) type data. The military also requires these types of data but with special emphasis on global coverage with timely direct, or stored readout data in specified

Special Access Required Classified Space Project Nur

Approved for Release: 2020/02/07 C05114971

WORKING FAPER

areas of military interest. Moreover, in view of the state-of-the-art expected in the 1968-1971 period, the discussion was limited to operational meteorological satellite capabilities having visual and infrared sensors to determine cloud distribution and tops. Various satellite system combinations (military, civilian, or mixed) were considered which would theoretically meet these requirements. As shown in Attachment 2, a system consisting of one civilian and four military satellites would cost about \$21 million annually. A system composed of four civilian satellites would cost about \$38 million annually, and the currently planned system which is composed of one civilian and three military satellites, would cost about \$18 million annually. The discussions clearly indicated that although numerous alternatives appear to be possible for the long range, there appears to be no area of overlap which could be eliminated, curtailed or combined to effect cost savings over the next few years. The group concluded that so far as the near-term is concerned, the presently planned cooperative system composed of one civilian and three military satellites is the best solution.

(S/GAR)—The problems associated with the adoption of a different civilian/military system concept were considered to be enormous due to the nature of the programs involved, international commitments, and other operational problems, such as availability of data and security requirements. For example, in accordance with a 1963 bilateral agreement between the United States and the USSR, data from the meteorological satellites of both countries are exchanged over a direct link between Washington and Moscow. Under the U.S. policy for peaceful use of space, data from U.S.

Approved for Release: 2020/02/07 C05114971

THORE -

satellites is freely available to the World Meteorological Community through the World Meteorological Center. The Automatic Picture Transmission (APT) system on the TIROS Operational Satellite (TOS) program has been publicly announced in the United Nations with all members invited to participate in the program. Meteorologists in over 50 countries have begun to place major emphasis on dependable routine receipt of the APT pictures for operational forecasting. Thus, the APT-equipped satellites have become an integral part of the World Weather Watch, an international meteorological observation system, now under development. During 1967, the National Environmental Satellite Center (NESC) provided training and study facilities for the World Meteorological Organization, NATO and AID Fellows from Argentina, Australia, Belgium, Hungary, India, Israel and Poland for periods ranging from one week to six months. Scientists from many other countries also visited NESC for shorter periods during which they were briefed on satellite activities. The operation of a classified military system as an integral part of the national civilian system in such an environment would be most difficult, would probably still require separate facilities, and even under the best circumstances, would severely complicate U.S. international relations.

Approved for Release: 2020/02/07 C05114971

urrig fift

(S/GAR) In the area of research and development, it was determined that NASA currently conducts experimental projects and fundamental research for both programs at an annual cost of about \$47 million. The results of these efforts are used by NASA and DOD in the development of the individual operational systems. DOD developments are planned at an annual rate of about \$10 million. No areas of overlap in the development of flight hardware,

which is conducted by both agencies were uncovered and continued reciprocal visibility into both development programs, was considered vital. Recommendations:

HORKING PAPER

Approved for Release: 2020/02/07 C05114971

and Love hand I & haven I

Based on the above review, we recommend that:

1. (9/MAR) The current military and civilian system mix be continued for the near-time. Future planning, as in the past, should consider the cost effectiveness of other system combinations as well as the validation of the stated civilian and military requirements.

2. (S/SAR) The present R&D programs be continued.

3. (U) Military and civilian programs receive continuing review for the purpose of eliminating any overlapping and duplicatory effort and presenting effective solutions in the RDT&E efforts of both agencies.

4. (U) No further study with regard to near-term cost savings be made at this time.

RECURRING COSTS

(Including Spacecraft, Boosters and Launch Services)

	Prog	ram 417	TOS/TIR	<u>ds-m/itos</u>
or 1968	Block IV	\$2.5 M	TOS(APT) TOS(AVCS)	\$6.2 M \$6.2 M
1969 1970 1971 1972 1973	Block V	\$3.0 M ea. \$3.5 M \$3.5 M \$3.5 M \$3.5 M \$4.8 M	69 TIROS_M, 1705 A 70 ITOS 2, B 71 ITOS C 72 ITOS D,= ITOS E	\$9 M en. \$9 M en. \$9 M \$9 M \$9 M en. \$9 M

417/NOMSS COST RATIO

ĊY	1968		1/2.5
	1969		1/3
	1970		1/2.5
	1971		1/2.5
	1972		1/2.5
	1973		1/1.9

Atch 4

1.15

Special Access Required Ulassified Space Projects Number_____

a f		Approved for Release: 2020/02/07 <u>C05</u>	114971	
	ATT/NOMES Sale	lite Costs Performance	and South	ch Schoolulas
		SASTONO PERFORMANCES	n faran ana ang sana ang sana I	V
	Program 41	-7	TOS/TIROS	<u>-M/ITOS</u>
	CY 1968 Block IV COST \$2.5 m/lum	l Satellite On-Orbit l Day Observation (Obs) 4.8 NM Resolution (Res) Synoptic/Tactical Quality Flexible Assending-Node (1/N) observation time (o,r.)	TOS (APT) Cort \$6.2 m/dring	l Satellite On-Orbit l Day Obs ~4 NM Res. Synoptic Quality Fixed 0900 A/N O.T.
			TOS (AVCS) \$612 m/Lentard	l Satellite 1 Day Obs. 2 NM Res Synoptic/Tactical Fixed 1500 A/TO.T
	\$3.0M/launch TRo	3 Satellites 3 Day/Night Visual Obs. 4 NM to 1 Moon) 3 Day/Night IR Obs (Res-2MM) (CCC) Synoptic/Tactical Tactical Encrypted 3 Day Tactical (1/3 NM) VISUAL (Res- V3 MM)	·	l Satellite l Day Visual - 2 NM Res. (Hoss-1966-Block-IV Viufcon) l day, l night <i>IR Obs</i> IR-Obs-(A-NA) (Res-4NM) Fixed 1500 A/N 0.T (0900 Possible) No encryption
	1970 Block V - 71 \$3.5m/lannek	Same as Above Plus Gamma Radiation Detector, USN Readout. Provisions for Command/ Stored Data Encryption if directed.	ITOS А,В,С \$9 <i>Р/Це</i> сся	Same as TIROS-M. No plans for RF power for direct USN Readout.
	1972 Block V J3.5er/lanneh	Add Vertical Temperature Spectrometer and ID B Day/Night Resolution JR obs of 1/32NM (Res. V3NM)	ITOS D 参? m	<pre>1 Satellite Same as above plus direct readout (</pre>
	1973 Block V A & M / lawel	Sensor res Improved Sensorres Resolution	ITOS E ギゥハ	Same as ITOS D.

Special Access Required Classified Space Projects Number 4/17

OLONET

Atch 5